Progress in isotope tracer hydrology in Canada

J. J. Gibson,¹* T. W. D. Edwards,² S. J. Birks,² N. A. St Amour,² W. M. Buhay,³ P. McEachern,⁴ B. B. Wolfe^{2,5} and D. L. Peters¹

¹ Water & Climate Impacts Research Centre, National Water Research Institute, University of Victoria, Victoria, BC, Canada
² Department of Earth Sciences, University of Waterloo, Waterloo, ON, Canada
³ Department of Geography, University of Winnipeg, Winnipeg, MB, Canada
⁴ Air & Water Branch, Science & Standards Division, Alberta Environment, Edmonton, AB, Canada
⁵ Department of Geography and Environmental Studies, Wilfrid Laurier University, Waterloo, ON, Canada

Abstract:

An overview of current research in isotope hydrology, focusing on recent Canadian contributions, is discussed under the headings: precipitation networks, hydrograph separation and groundwater studies, river basin hydrology, lake and catchment water balance, and isotope palaeohydrology from lake sediment records. Tracer-based techniques, relying primarily on the naturally occurring environmental isotopes, have been integrated into a range of hydrological and biogeochemical research programmes, as they effectively complement physical and chemical techniques. A significant geographic focus of Canadian isotope hydrology research has been on the Mackenzie River basin, forming contributions to programmes such as the Global Energy and Water Cycle Experiment. Canadian research has also directly supported international efforts such as the International Atomic Energy Agency's (IAEA) Global Network for Isotopes in Precipitation and IAEAs Coordinated Research Project on Large River Basins. One significant trend in Canadian research is toward sustained long-term monitoring of precipitation and river discharge to enable better characterization of spatial and temporal variability in isotope signatures and their underlying causes. One fundamental conclusion drawn from previous studies in Canada is that combined use of δ^{18} O and δ^{2} H enables the distinction of precipitation variability from evaporation effects, which offers significant advantages over use of the individual tracers alone. The study of hydrological controls on water chemistry is one emerging research trend that stems from the unique ability to integrate isotope sampling within both water quality and water quantity surveys. Copyright © 2005 John Wiley & Sons, Ltd.

KEY WORDS isotope hydrology; isotope mass balance; oxygen-18; deuterium; deuterium excess; surface water; groundwater; river basin hydrology

INTRODUCTION

Stable- and radio-isotope tracers have been widely applied in Earth systems studies, including hydrological and climatological research, for their ability to provide a sharper focus on some of the underlying processes that control chemical and physical behaviour of elements and compounds in the natural environment. The ability to study widespread effects has generally made naturally occurring tracers more useful and more environmentally accepted than artificially introduced tracers, as well as more transferable to a broader range of biogeochemical problems. Isotopes of particular interest for hydrological studies include the stable isotopes of water (¹⁸O, ²H), which are incorporated within the water molecule (H₂¹⁸O, ¹H²H¹⁶O), and exhibit systematic spatial and temporal variations as a result of isotope fractionations that accompany water-cycle phase changes and diffusion. Isotope fractionation produces a natural labelling effect within the global water cycle that has been applied to study a wide range of hydrological and climatic processes at the local, regional, and global scales. Anthropogenic nuclides, such as tritium (³H), another isotope incorporated in the water molecule (¹H³H¹⁶O),

^{*}Correspondence to: J. J. Gibson, Water & Climate Impacts Research Centre, National Water Research Institute, University of Victoria, Victoria, BC, Canada. E-mail: john.gibson@ec.gc.ca

have also proven useful for studying the dynamics of hydrological systems owing to the capability for tracing precipitation and recharge in the post-1960s era (e.g. Rank *et al.*, 1998). Other radioactive isotopes, such as ¹⁴C, are used for dating groundwater and other relatively old water sources. Solute isotope systems (e.g. carbon, nitrogen, strontium, boron, sulphur, chloride) also provide capability for labelling solute and pollution sources and, in general, for the study of hydrological and biogeochemical processes that control water quality (e.g. Hooper and Kelly, 2001). An extensive review of the application of isotope tracers to hydrological studies was recently published by Mook (2000). Herein, we focus on reviewing applications of the stable water isotopes (¹H, ²H, ¹⁶O, ¹⁸O), which are the most universal tracers in hydrological research, and among the most commonly applied in recent studies in Canada.

The use of stable oxygen and hydrogen isotopes as tracers in hydrologic studies has expanded over the past five decades following the initial description of systematic variations in world precipitation (Craig, 1961; Dansgaard, 1964), development of theory describing isotopic fractionation during evaporation (Craig and Gordon, 1965), and testing and validation under a range of field conditions (e.g. Fritz and Fontes, 1980; Gat and Gonfiantini, 1981; Gat, 1996; Clark and Fritz, 1997; Kendall and McDonnell, 1998; see also Gibson and Prowse (2000)).

Isotopic compositions are expressed conventionally as δ values, representing deviation in per mil (% ϵ) from the isotopic composition of a specified standard, such that $\delta^2 H$ or $\delta^{18} O = 1000 \times [(R_{sample}/R_{standard}) - 1]$, where R refers to the $^2H/^1H$ or $^{18}O/^{16}O$ ratios in both sample and standard. The most widely used standard in hydrological applications is the Vienna standard mean ocean water (V-SMOW), which approximates the bulk isotopic composition of the present-day global ocean reservoir, and hence has $\delta^2 H$ and $\delta^{18}O$ values both defined to be exactly 0% ϵ . This is a logical datum for hydroclimate studies, since evaporation from the oceans is the fundamental source of global atmospheric moisture, which provides the precipitation input for continental water cycling, and the isotopic composition of the oceans is more-or-less invariant on human time scales. Use of the δ scale referenced to V-SMOW also implies that most precipitation and continental waters will have negative values, indicating a lower heavy isotope content compared with the world oceans.

Isotope variations in precipitation are generally characterized by strong linear correlations between ¹⁸O and ²H that reflect mass-dependent partitioning of the water isotopes in the hydrological cycle. This coupling is exemplified by the global meteoric water line (MWL; Craig, 1961), defined as $\delta^2 H = 8 \cdot \delta^{18} O + 10$, which closely approximates the observed relation between $\delta^{18}O$ and $\delta^{2}H$ in mean annual amount-weighted precipitation world-wide (Figure 1). Variations in the isotopic composition of precipitation reflect climatic processes, including (i) meteorological conditions in the oceanic source area, (ii) rainout mechanisms (i.e. fraction of precipitable water and continental recycling), (iii) air mass mixing and interaction, and (iv) secondorder kinetic effects, such as those occurring during snow formation and during evaporation from raindrops (Araguás-Araguás et al., 2000). The existence of the MWL is consistent with a conceptual model where global atmospheric moisture arises primarily from a well-mixed source (i.e. the subtropical ocean surface) and undergoes progressive rain-out of mass and heavy isotopes during subsequent poleward atmospheric transport (Edwards et al., 2004). These effects produce a general shift towards lower heavy isotope content from coastal to inland areas and with increasing latitude. Strong coupling of air-mass vapour content and isotope depletion, often described as a multistep Rayleigh-type open-system distillation process, is well illustrated by comparison of the global fields of precipitable moisture and precipitation δ values (e.g. see Birks *et al.* (2002: Figure 2)), and is also reflected indirectly in the spatial relations that are observed between precipitation δ values and air temperatures at mid to high latitudes (Rozanski et al., 1993). The stability of the MWL, which is essentially a long-term isotope climate normal, is confirmed by the fact that it has changed little despite extensive augmentation of the dataset over the past 40 years, including significant contributions from Canadian networks that expanded spatially in the 1980s (Figure 1). From a monitoring perspective, the most notable Canadian contributions include operation of one of the longest continuous time-series records of ¹⁸O, ²H and ³H in precipitation (Ottawa), and expansion of networks to the Arctic in the 1990s, which has extended the range of isotope climate observations to the northern high latitudes.

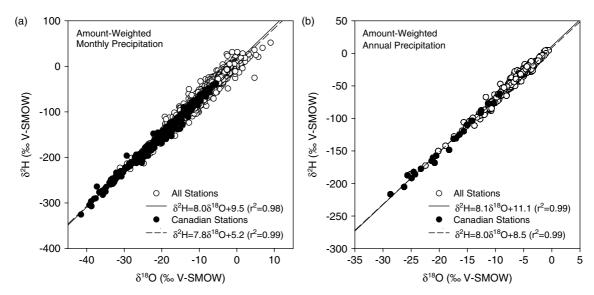


Figure 1. Cross-plots of ¹⁸O and ²H composition of precipitation and related regressions based on data archived within the IAEA/WMO Global Network for Isotopes in Precipitation (GNIP) during 1961–97. The Canadian contribution to this dataset is highlighted: (a) monthly amount-weighted precipitation, (b) annual amount-weighted precipitation. Note that the regressions are a close approximation of the global MWL of Craig (1961), and illustrate the systematic co-variance of ¹⁸O and ²H in precipitation input to hydrological systems

Amount-weighted $\delta^2 H$ and $\delta^{18} O$ values of monthly precipitation received over the year at individual sites also commonly plot in strongly linear clusters in $\delta^2 H - \delta^{18} O$ space close to the MWL, and best-fit local MWLs drawn through these clusters can provide isotopic input functions for local hydrological studies. Substantial seasonal variability is typical, especially in cold regions, with winter precipitation generally strongly depleted and more variable in heavy-isotope content compared with that received during the summer season (Figure 2). Seasonal changes typically produce shifts along the MWL, which accounts for the extended range of isotope compositions observed in monthly versus annual δ values (Figure 1).

Groundwaters generally reflect the isotopic signature of precipitation in the zone of recharge, although individual reservoirs may acquire signatures reflecting their mean residence time and seasonal timing of inputs, as modified by mixing between other sources, such as river water or artificial recharge. Although transpiration does not generally fractionate the heavy-isotope signature of groundwater, evaporation from bare soil may produce isotopic enrichment of groundwater, leading to offset below the MWL (see Gat (1996)). Evaporation from surface detention storage prior to recharge may likewise produce minor evaporative enrichment. Mixing of recharge with the *in situ* groundwater pool tends to mute seasonal variations in the latter, particularly in deep, well-connected systems, and often enables distinct labelling of individual rainfall events. This labelling effect has been extensively applied to partition streamflow hydrographs into event and pre-event contributions using isotope hydrograph separation. For large river basins, the lag and the degree of damping of seasonal isotope signals in river discharge can be useful indicators of the mean residence time and the effective groundwater reservoir volumes respectively (Gibson *et al.*, 2002a). Isotopes have also been important tools for the study of glacial and pro-glacial systems (see Stichler and Schotterer (2000)), and a wider range of water-cycle processes (Gibson and Prowse, 2000; see also Gat and Gonfiantini (1981)).

Evaporation produces characteristic heavy-isotope enrichment (also known as kinetic fractionation) in surface waters, owing to lower molecular diffusivities in air of water molecules containing the heavy isotope species (Gonfiantini, 1986). The isotopic signatures of neighbouring water bodies receiving input of similar isotopic composition typically lie along more-or-less well-defined linear arrays in $\delta^2 H - \delta^{18}O$ space, termed local evaporation lines (LELs; see Figure 3), which deviate from the MWL (slope \sim 8) along slopes that

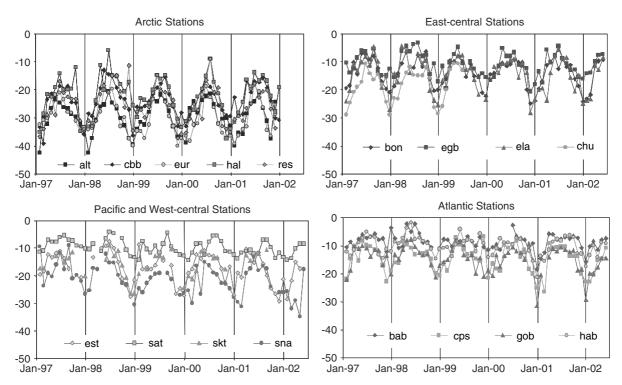


Figure 2. Time series of monthly $\delta^{18}O$ in precipitation from stations in the active Canadian Network for Isotopes in Precipitation (CNIP) network (above) illustrating clear regional differences in the annual cycle, as well as in their response to interannual variations in climate. Note, for example, very depleted winter $\delta^{18}O$ for the Atlantic stations during the winter of 2000–01, which accompanied a period of greater-than-normal southerly penetration of cold Arctic air. δ^2H and d-excess trends are also available from CNIP (not shown)

usually range between 4 and 7, depending on local atmospheric conditions during the evaporation season, primarily relative humidity, temperature, and the isotopic composition of ambient moisture. Studies conducted across northern areas of Canada have also shown a systematic steepening of LELs associated with climate shifts and enhanced seasonality towards higher latitudes, although more northerly areas also tend to have lower maximum offsets (Figure 3). Intersection of the LEL with the MWL often provides a useful empirical approximation of the weighted-mean isotopic composition of input waters to a catchment, and displacement of a given lake water along the LEL provides an index of water balance, which can be quantified in terms of evaporation: inflow ratio (E/I) via isotope mass balance considerations, as discussed in the section Lake and Catchment Water Balance.

Recent Canadian advances in development of techniques and new applications, including precipitation networks, hydrograph separation and groundwater studies, river basin hydrology, lake and catchment hydrology, and palaeohydrology, are reviewed in the following sections.

PRECIPITATION NETWORKS

Collection and analysis of precipitation isotope data in Canada, a long-standing contribution to the IAEA/WMO GNIP database, has shown that the distribution of amount-weighted isotope fields across Canada reflect differences in the dominant meteorological regimes (Pacific, Arctic and/or Gulf Stream) associated with each region (Fritz *et al.*, 1987, Moorman *et al.*, 1996). Although these efforts were fundamental in providing local hydrological input functions and calibration for palaeoclimate archives, there was growing awareness of the

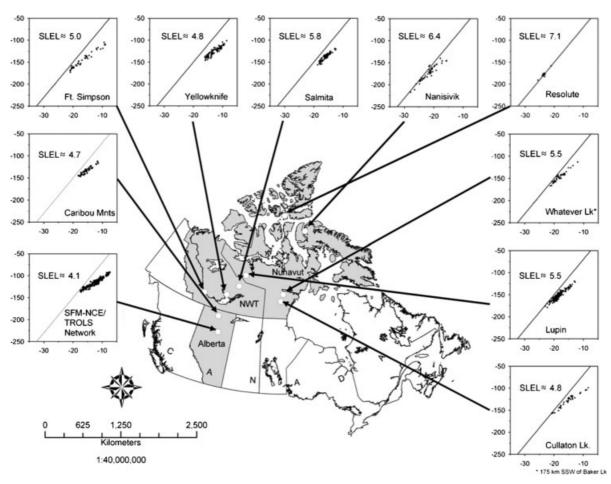


Figure 3. Map of research sites and associated cross-plots of ¹⁸O versus ²H for lakes and shallow wetlands sampled in areas of Alberta, Northwest Territories and Nunavut, Canada. Note that LELs fall below the MWL (solid lines). As shown, the slope of LELs (*S*_{LEL}) tends to steepen with latitude, and the total displacement from the MWL tends to diminish. Data are compiled from Gibson (1996; Gibson *et al.*, 1998, 2002b)

significant value of longer term networks to monitor ongoing and dynamic evolution of the global water cycle. Essentially, these snapshots of the isotope climatology of Canada were limited by the spatial and temporal patchiness of the existing Canadian data. Recent efforts to improve upon this situation include the CNIP, initiated as a joint venture between university and government researchers, and supervised by a scientific subcommittee of the Canadian Geophysical Union, to provide the spatial and temporal data necessary to examine the sensitivity of isotope fields to changes in circulation patterns, particularly in northern areas, where the signal-to-noise ratio is much lower.

The network consists of 18 stations (Figure 4) distributed across Canada (spanning almost 40° of latitude and 70° of longitude) collecting weighted monthly precipitation samples for δ^{18} O and δ^{2} H analyses. This marks the first time that both the southern and northern regions of the country have been sampled simultaneously. Sampling of the southern stations was initiated in 1997 to supplement an existing informal arctic network (now formally incorporated in CNIP) resulting in a 5 year dataset for the entire country (Figure 3), encompassing a complete El Niño–southern oscillation (ENSO) cycle. The arctic subset of the data includes over a decade of sampling and, consequently, is suitable for evaluating the isotopic expression of the Arctic oscillation (AO).

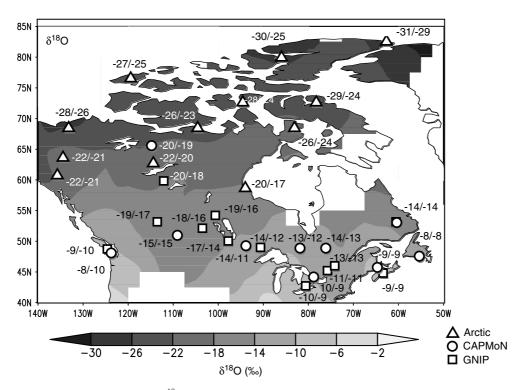


Figure 4. Map of long-term amount-weighted $\delta^{18}O$ in precipitation across Canada based on the GNIP and CNIP. CNIP incorporates both the Arctic and Canadian Air and Precipitation Monitoring (CAPMon) networks

The sensitivity of isotope-climate signals to modes of interannual variability such as ENSO and AO is of interest because the latter are a primary cause of interannual climate variability. The effects of ENSO are felt not only near the source in the equatorial Pacific Ocean, but also at higher latitudes; however, the strength, location and timing of climate variations in extratropical areas are less predictable, since they are the result of oceanic and atmospheric teleconnections. Time series of monthly δ^{18} O (Figure 2), δ^{2} H and d-excess (not shown) collected between 1997 and 2001 as part of the CNIP network show clear regional differences in both the magnitude of the annual cycle and in the response to interannual variations in climate. Across Canada, the annual cycle of δ^{18} O varies with latitude and continentality, with the largest annual ranges found at arctic and continental interior stations, and more subdued annual cycles at coastal stations (Figure 2). The strongest climate anomalies are typically found during the winter following the 1997 El Niño event, consistent with a strengthening of the Pacific North American pattern (Shabbar and Khandekar, 1996; Shabbar et al., 1997; Bonsal and Lawford, 1999). The isotope fields for the winter of 1997 were fairly typical; however, the spring following the 1997 El Niño included anomalously positive δ^{18} O values, as well as more variable d-excess values in some regions. Very depleted winter δ^{18} O values were sampled at the Atlantic stations during the winter of 2000-01, a period corresponding to the negative phase of the AO and a greater penetration of arctic air south in this region. The d-excess time series for the east-coast stations also includes an apparent longer term trend of increasing d-excess values over the 1997-2001 period. A review of the associated isotope anomalies in precipitation in the interior of Canada is presented by Birks (2003).

Regional networks are also under development in Canada. Building on the initiatives of the CNIP, the recently established Manitoba Network for Isotopes in Precipitation (MNIP) enlists a network of Manitoba schools to collect precipitation. During phase 1 of MNIP, which began in January 2003, 20 schools have been issued precipitation collection devices and a number of other locations are being considered to expand

the network in the near future (phase 2). Manitoba, situated in the heart of North America, is an ideal place to study the influence of air masses on the isotopic composition of precipitation. The province is affected by a wide variety of air masses and, importantly, is subject to considerable short- and long-term atmospheric circulation variability. For example, a particular month can be dominated by deep upper level troughing in one year (often associated with colder than normal temperatures), but the same month in the following year can be dominated by pronounced upper level ridging (usually associated with warmer than normal temperatures). Thus, analogues for a wide variety of circulation anomaly scenarios of interest to climatologists, and others, are observed in Manitoba. The dense distribution of MNIP precipitation collection sites supports the spatial resolution (2.8° longitude) necessary to test atmospheric global circulation models and higher resolution regional climate models that incorporate precipitation isotope data. With a dense network of stations from across the province of Manitoba, MNIP will be in a position to investigate the influence of atmospheric anomalies (e.g. height and flow anomalies) on the isotopic composition of precipitation. A successful MNIP programme is expected to foster development of similar precipitation isotope networks in other parts of Canada.

HYDROGRAPH SEPARATION AND GROUNDWATER STUDIES

Two- and three-component isotope hydrograph separations are commonly applied in small-scale catchment studies, particularly during rainfall or storm events, to identify the origin, timing, and pathways of surface and subsurface runoff, with the primary objective of evaluating streamflow generation mechanisms. Often, isotope tracers are applied in conjunction with geochemical tracers (major ions, trace elements, dissolved organic carbon, etc.) to provide capability for labelling interactions with specific substrate materials such as bedrock or organic layers. One of the earliest applications of stable isotopes to define the pre-event and event water components of watershed runoff was carried out by Fritz et al. (1976), with subsequent applications in various physiographic regions of Canada (e.g. Sklash et al., 1976; Krouse et al., 1978; Sklash, 1978, 1979; Sklash and Farvolden, 1980, 1982; Bottomley et al., 1985, 1986; Obradovic and Sklash, 1986; Blowes and Gillham, 1988; Moore, 1989; Buttle and Sami, 1990, 1992; Wels et al., 1990, 1991a,b; Gibson et al., 1993a; Waddington et al., 1993; Allan and Roulet, 1994; Hinton et al., 1994; Buttle et al., 1995; Maclean et al., 1995; Peters et al., 1995). Comprehensive overviews of methodology and field applications have been presented elsewhere (e.g. Buttle, 1994; Kendall and McDonnell, 1998). The large majority of past studies have established that stormflow in small, forested or wetland headwater catchments in Canada is dominated (>60%) by water stored in the basin prior to a runoff event. A number of recent studies in Canada, conducted in a wide range of hydroclimatic settings, have reaffirmed these findings (e.g. Laudon and Slaymaker, 1997; Buttle and Peters, 1997; Cey et al., 1998; Brassard et al., 2000; Gibson et al., 2000; Metcalfe and Buttle, 2001; Fitzgerald et al., 2003).

In general, isotope hydrograph separation, applied in conjunction with physical monitoring, has been helpful for establishing or redefining conceptual models of water delivery on the hillslope or small catchment scale. Buttle and Peters (1997) found that simultaneous monitoring of conservative and non-conservative tracers in streamflow offers additional insight on the age and flow paths of water reaching the basin outlet. The study of Metcalfe and Buttle (2001) also highlighted the need to carry out multi-event or multiyear hydrometric measurements and water sampling in a poorly drained boreal landscape dominated by wetlands, because they found that the dominance of source waters (old versus new water) and flow pathways (surface water versus deep groundwaters) varied from year to year depending on the intensity of the snowmelt period, the amount of premelt storage of water, and the extent of soil thawing. For instance, a frost table close to the surface and large premelt storage in surface depression will lead to high flows primarily of meltwater routed over wetland surfaces. Conversely, a year with low melt intensity, low storage levels and greater active layer development was dominated by old water contributions travelling to the stream channel via deeper wetland subsurface routes.

A modelling study of a headwater wetland in Oak Ridges Moraine in southern Ontario by Brassard et~al. (2000) revealed that groundwater–surface water mixing during rainstorm events could explain the majority of isotopic signature in the stream and could also be used to measure the extent of potential secondary runoff mechanisms, such as pipeflow. A study of the interaction between groundwater and surface water was also undertaken in a small agricultural watershed in southern Ontario (Cey et~al., 1998). Hydrograph separations were conducted using δ^{18} O and electrical conductivity on two large rainfall events with different antecedent moisture conditions in the catchment. Both events showed that pre-event water (groundwater) dominated streamflow and flow in tile drains, with 64–80% of the total discharge contributed by pre-event water. An innovative study by Spoelstra et~al. (2001) also applied isotopes of nitrogen and oxygen to distinguish between two sources of nitrate in surface waters and groundwaters in two forested catchments within the Turkey Lake watersheds, Ontario. Waddington and Devito (2001) presented a novel approach to hydrograph separation using an inexpensive irrigation device for artificial application of environmental tracers in hillslope and wetland runoff studies.

In a steep bog–forest watershed in north coastal British Columbia, a three-component hydrograph separation analysis using δ^{18} O and δ^2 H showed that shallow hillslope groundwater dominated bog and event water as runoff generation sources in a hyper-maritime bog–forest catchment (Gibson *et al.*, 2000). Importantly, this study also showed that the deuterium excess parameter, defined as $d = \delta^2$ H $- 8\delta^{18}$ O (see Froehlich *et al.* (2002)), which varies seasonally in west coast precipitation, has the potential to label water sources (e.g. bogs, shallow and deep groundwater) according to their residence times. Observations at a nearby coastal headwater swamp revealed that the groundwater regime is dominated by rapid infiltration and short, emergent flow paths. With relatively short turnover time, potential disturbances to the system by harvesting of upslope areas can be expected to occur rapidly (Fitzgerald *et al.*, 2003). At higher elevation sites in the Coast Mountains of British Columbia, isotope hydrograph separation predicted consistent high prestorm water contribution from subalpline and alpine basin outlets (Laudon and Slaymaker, 1997). The authors suggested that pressure propagation from the macropore (fractured bedrock) system could generate the rapid efflux of stored water to the stream channel, and rainfall was believed to runoff as overland flow due to the steep slopes in combination with hydrophobic soils until it can enter the subsurface environment.

A study by McEachern (2004) also shows the application of isotope techniques for defining the range in response of northern boreal forest basins to storm events where topographic characteristics and variable proportions of peatlands, and thus antecedent moisture conditions, give rise to highly variable local runoff responses. Combined with geochemical tracers, isotope signatures were used to highlight the importance of rapid response through organic soil pathways, where low topographic slope and discontinuous permafrost create relatively shallow aquitards, when compared with more steeply sloped catchments, where infiltration was unrestricted and piston flow of older water dominated stream discharge. McEachern (2004) further shows that lowland basins in areas underlain by discontinuous permafrost may be more sensitive to disturbances, such as timber harvesting or forest fire, because water tables are more likely to intersect organic soils. Increased export of nitrogen, phosphorus and carbon in lowland versus upland basins was attributed to enhancement of water storage in these areas due to reduction in evapotranspiration following the disturbance (McEachern, 2004).

Recent advances have also been made in understanding the process of isotope fractionation during snowmelt. Although the majority of this work has been conducted outside Canada, the findings have significant implications for application of hydrograph separation during spring freshet in the Canadian environment. Detailed laboratory experiments and modelling have shown that a 1-4% enrichment in $\delta^{18}O$ of meltwater can arise under a plausible range of conditions due to isotopic exchange between liquid and ice as meltwater percolates down through the snow column (Feng *et al.*, 2002; Taylor *et al.*, 2002). In field studies of deep, slow-melting snowpacks, such changes in the isotopic signature of meltwater have also been verified (e.g. Unnikrisha *et al.*, 2002). The main implication of this work is that the bulk snow composition measured prior to melt may not be adequately characterized as a static end-member for hydrograph separation analysis, although the magnitude of this effect remains to be measured under a wider range of field conditions, including

conditions commonly observed in non-alpine, northern regions of Canada (i.e. lighter snowpacks and rapid melt). Importantly, Laudon *et al.* (2002) present a simple method that greatly improves the separation of event and pre-event water during snowmelt by accounting for both spatial and temporal change in snowmelt isotopic signal and the temporary storage of meltwater in the catchment.

Groundwater studies have increasingly relied on isotope tracers for labelling water sources and interactions in the subsurface. Examples of these applications include the study of groundwater–surface water interaction in a coastal area of the Great Lakes (Huddart *et al.*, 1999) and in fractured bedrock terrain (Oxtobee and Novakowski, 2002), mine and mineral deposit hydrogeology (Douglas *et al.*, 2000; Harrison *et al.*, 2000; Sie and Frape, 2002; Aravena *et al.*, 2003), and groundwater as a climate archive (Remenda *et al.*, 1994; Remenda and Birks, 1999; Birks *et al.*, 2000). Numerous studies have also addressed contaminant tracing (Killey *et al.*, 1998), although an exhaustive review of this topic is beyond the scope of this article.

RIVER BASIN HYDROLOGY

In addition to small-scale catchment studies, the stable isotopes of water have the capability for application in large river basin studies for partitioning relative contributions of flow derived from uniquely labelled geographical sources or distributed components, such as direct precipitation runoff, shallow and deep groundwater, and surface waters including lakes and wetlands. Isotopic responses are often complex in large rivers, reflecting the cumulative influence of hydrological processes from precipitation to discharge and including the influence of groundwater, melting glaciers, dams, lakes, karst terrain, evaporation, snowmelt events, and tributary mixing. Recent global initiatives, such as the IAEAs Coordinated Research Project 'Isotope tracing of hydrological processes in large river basins', have shown that river discharge signatures provide insight into the basin-integrated hydroclimate forcings on water cycling, such as precipitation variability (e.g. changes in condensation temperature, latitude/altitude of precipitation, air mass mixing and recycling, distance from ocean source, and seasonality) and evaporation from the river or contributing sources (Gibson et al., 2002a). The IAEA network, which includes river basins in arctic, temperate and tropical areas, the arid zone, and lowland and alpine drainages, is poised to monitor monthly isotope signals in runoff over the next 5 years from 22% of the continental land surface, accounting for approximately 33% of the global river discharge. The Canadian contribution to this programme includes water sampling at 22 stations in the Mackenzie basin (Figure 5) and three stations in the Ottawa-St Lawrence river system, and has stimulated interest in development of similar networks in the South Saskatchewan and Coppermine River basins. In addition to collectively improving global capability for isotope hydrology studies and closing the continental isotope mass balance, researchers involved in the project are seeking to improve understanding of linkages between water and nutrient cycling, pollution sources, salinity controls and other water quality issues, as well as hydrological model validation and climate and environmental change detection, particularly where long-term datasets are available.

Sustained Canadian research efforts to study hydrological processes in large river basins have focused mainly on the Mackenzie River basin within programmes such as the Mackenzie GEWEX study and more recently the IAEA project, although significant hydrological and biogeochemical tracing studies have also been undertaken on the lower Great Lakes drainage basin (Gat *et al.*, 1994; Machavaran and Krishnamurthy, 1995; Yang *et al.*, 1996; Hélie *et al.*, 2002), the Ottawa River (Telmer and Veizer, 2000), the Frazer River (Cameron *et al.*, 1995) and basins outside of Canada (Lee and Veizer, 2003). The Mackenzie River, draining an area of $1.78 \times 10^6 \text{ km}^2$, incorporates a diverse range of geographic source regions, including 8 of the 15 distinct ecoclimatic regions identified in Canada (Ecoregions Working Group, 1989). The basin is mountainous in the west and relatively flat-lying in the east, with strong north–south climatic gradients, and generally cold, dry climate conditions compared with other large river basins in the world. As a major contributor of freshwater discharge to the Arctic Ocean, the river is also distinct due to the occurrence of several large lakes (Lake Athabasca, Great Slave Lake, Great Bear Lake) that naturally act as flow, sedimentation, and biogeochemical

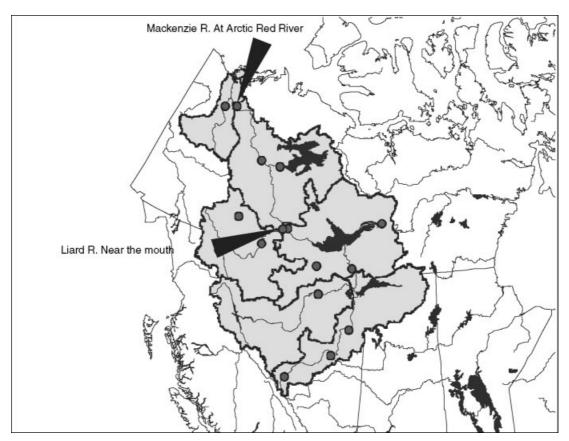


Figure 5. Map of northwestern Canada showing the water sampling network for isotopes initiated in 2002 within the Mackenzie basin (shaded). Labels indicate stations with longer time-series monitoring history. Note that the hydrometric station on the Mackenzie at Arctic Red River, which essentially incorporates the runoff of the whole basin, is situated slightly upstream of the mouth to avoid the complex Mackenzie delta region. Stations situated within Alberta are operated by Alberta Environment as part of the Long-term River Network. Stations situated in the Northwest Territories and Yukon are operated by the Water Survey of Canada. Water sampling for stable isotopes is coordinated by researchers at Environment Canada's National Water Research Institute. Seven additional water sampling stations in smaller tributaries are not shown

regulators along its main drainage network. Earliest work to define variations in δ^{18} O the Mackenzie Basin by Hitchon and Krouse (1972) showed systematic variations in discharge from tributaries and sub-basins. Notably, the most depleted isotope signatures (<-20% in δ^{18} O) were observed in tributaries of the Western Cordillera, especially the Mackenzie Mountains (minimum of -22.9% in δ^{18} O), which are characterized by higher altitude precipitation, greater snowfall, and higher runoff/precipitation ratios than other parts of the basin. In shield-dominated areas to the east of Great Slave Lake and Lake Athabasca, and to a lesser extent in the central boreal–taiga plains, tributary runoff was found to be enriched in δ^{18} O, reflecting contributions from lake and wetland evaporation in low-relief areas where rivers traverse extensive string-of-lakes and bog–fen drainage networks. ¹⁸O values in major tributaries typically ranged between -16 and -14% in shield areas, with peak enrichment observed in wetland-dominated drainage of the south-central Boreal Plain (Wabasca River $\sim-13.9\%$). A synoptic plot showing evolution of δ^{18} O along the Mackenzie–Athabasca River system (Figure 6) constructed from the data of Hitchon and Krouse (1972) reveals a pattern of regular fluctuations of ¹⁸O from headwaters to mouth due to interaction of tributaries draining both western alpine regions (with depleted isotope signatures) and eastern lowlands (with enriched isotope signatures), overprinted by lake storage effects. In general, lakes serve a regulatory role in the runoff regime by reducing seasonality

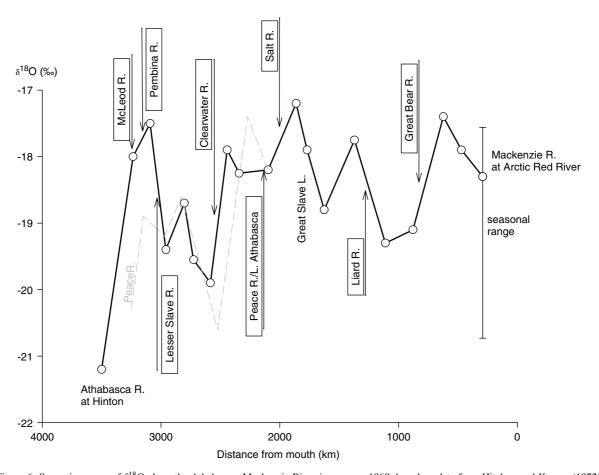


Figure 6. Synoptic survey of δ^{18} O along the Athabasca–Mackenzie River in summer 1969, based on data from Hitchon and Krouse (1972). Boxed text identifies the confluence of other major tributaries, with eastern tributaries shown above the curve and western tributaries shown below the curve. Dashed line denotes synoptic trends along the Peace River, a major tributary to the Mackenzie River

of discharge and amplitude of isotope variations. The 2-3% overall enrichment of ^{18}O from headwaters to mouth, despite the north-flowing drainage network and northeastward decrease in ^{18}O in precipitation across the region (see Figure 4), emphasizes the cumulative importance of open-water evaporation losses in the basin water budget ($\sim 10\%$).

Research within the Mackenzie GEWEX study has focused for the last 5 years on collection of isotopes in discharge and related hydrological components in the Liard Basin and five wetland-dominated tributary basins ranging from 200 to 2050 km² to assess the timing and relative contributions of snowmelt, groundwater and surface water sources to streamflow (Hayashi *et al.*, 2005; St Amour *et al.*, 2005). In addition to direct assessment of runoff generation mechanisms, the studies have endeavoured to develop isotope tracers as diagnostic variables for evaluating and tuning hydrological models (Stadnyk *et al.*, 2005). Seasonality in the isotope composition of discharge has been found to be pronounced, with systematic responses observed during the ice-on and ice-off periods due to changes in dominant source waters. A multiyear time series of δ^{18} O, as shown for the Liard River basin near the mouth (Figure 7a), reveals a strong decline in heavy isotope content during spring freshet due to enhanced snowmelt contributions and a steady increase in heavy isotope content during the ice-off period due to inputs of summer precipitation, groundwater and surface water. A substantial decline in heavy isotope content is also noted for the ice-on period, attributed to the increase in relative

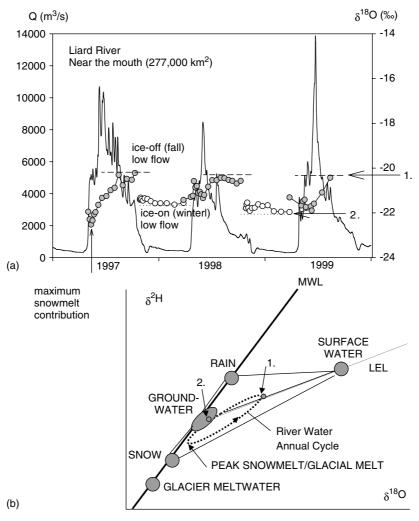


Figure 7. (a) Time series of discharge (solid line, m^3 s⁻¹) and $\delta^{18}O$ (circles) in the Liard River sampled near the mouth showing seasonal fluctuations. Grey circles denote isotope measurements during the ice-free period, whereas open circles depict ice-on conditions. (b). ¹⁸O versus ²H schematic showing major water sources (glacial meltwater, snow, groundwater, rain and surface water) that control the river water annual cycle. 1 and 2 denote the ice-off (fall) and ice-on (winter) low-flow set-points (see text for discussion)

contribution of deep groundwater versus precipitation and surface water sources under ice. Important set-points in the seasonal cycle include ice-off low-flow and ice-on low-flow conditions, which reflect the maximum surface water plus precipitation and the maximum deep groundwater contributions respectively (Figure 7b; see also Gibson and Prowse (2002)). Similar responses are observed at the basin outlet (Mackenzie River at Arctic Red River), where peak flow produced by snowmelt typically occurs in April (around day 150), and coincides with roughly a 2% depletion in δ^{18} O during typical years. Note that significantly higher depletions during freshet are often observed in smaller tributaries, where snowmelt tends to occur more uniformly over time. At the basin outlet, constant or subtle declines in δ^{18} O (to \sim -19‰) may be observed during extended winter periods when groundwater becomes the dominant flow source, although increases in δ^{18} O to -17.5% highlight periods when drainage of water from Great Slave Lake is the dominant flow source (Gibson *et al.*, 2003).

Canadian research has also included analysis of winter streamflow and ice fractionation processes under river-ice cover (Gibson and Prowse, 1999, 2002). They described a multiyear isotope sampling survey conducted in the Liard–Mackenzie River basins, and show systematic isotopic patterns in vertical cores of congelation ice (black ice) obtained from rivers and from numerous tributaries. Gibson and Prowse (2002) attributed these patterns to primary streamflow signals, but with isotope offsets close to the equilibrium ice—water fractionation. The results, including comparisons with the isotopic composition of fall and spring streamflow measured directly in water samples, suggest that isotopic shifts during ice-on occur due to gradual changes in the fraction of flow derived from groundwater, surface water and precipitation sources, similar to the larger rivers (see Figure 7).

Longer term water sampling stations within the Mackenzie River basin were established in 2002 to capture both spatial and temporal variability in isotopic signatures better at gauged locations (Figure 5). These efforts are aimed towards partitioning of water from distinct geographical source regions previously identified by Hitchon and Krouse (1972), and to test and calibrate isotope-capable models (e.g. Stadnyk *et al.*, 2005). Importantly, these surveys will include both δ^{18} O and δ^{2} H to enable distinct labelling of cumulative evaporation losses. Ongoing studies, such as the NSF-funded Pan-Arctic Transport of Nutrients, Organic Matter, and Suspended Sediments PARTNERS, are also endeavouring to compare the isotope composition of discharge from the Mackenzie River with other major rivers of the northern circumpolar region, in part to understand and partition the freshwater sources and their interaction within the Arctic Ocean (B. Peterson, Marine Biology Lab, Woods Hole, personal communication). Synoptic surveys of isotope composition are also being conducted along the Mackenzie River during 2003 (T. Dick, University of Manitoba, personal communication).

One particularly exciting aspect of the river basin work is that monitoring of isotope signatures in discharge can be applied to characterize basin-integrated evaporation and transpiration as separate, coupled fluxes (e.g. Gibson *et al.*, 1993a; Gibson and Edwards, 2002). The ability to partition these vapour transfer mechanisms is based on the fact that evaporation causes predictable isotopic enrichment, whereas plant-mediated vapour exchange (transpiration) does not. The basic concept for partitioning is outlined below.

In conventionally gauged catchments, water budgets are normally calculated according to

$$P = \text{ET} + Q \pm \Delta S$$
 (gauged, no isotope sampling) (1)

where P is precipitation, ET is evapotranspiration, Q is discharge, and ΔS is change in storage (often assumed to be zero for long-term periods with stable climate).

Used independently, mean annual isotopic data from a river can be useful for partitioning the fraction of water loss by evaporation E from open waters and soils from the contributing catchment area and allows the following partitioning of the water balance:

$$P = E + (T + Q) \pm \Delta S$$
 (ungauged, isotope sampling) (2)

This is particularly useful where evaporative enrichment is pronounced (i.e. open water or soil evaporation results in a substantial water loss as a percentage of total water losses).

In a situation where both physical and isotope information are used together, it may be possible to carry out a full partitioning of E and transpiration T to distinguish the following components:

$$P = E + T + Q \pm \Delta S$$
 (gauged, isotope sampling) (3)

As CO₂ uptake during photosynthesis is coupled to the transpiration processes alone, this approach has allowed for better characterization of the net primary productivity, as demonstrated for the Ottawa and Mississippi river basins by Telmer and Veizer (2000) and Lee and Veizer (2003) respectively. Although further research is required to ground-truth evaporation and transpiration partitioning for individual terrain types, the distinct labelling of these fluxes has already been demonstrated from tower-based flux-gradient measurements (Brunel *et al.*, 1992; Wang and Yakir, 1996).

LAKE AND CATCHMENT WATER BALANCE

The isotope mass balance approach for estimating water balance parameters has been demonstrated in previous studies of open water bodies (Dinçer, 1968; Gat, 1970, 1981; Zuber, 1983; Krabbenhoft *et al.*, 1990) and was reviewed in detail by Gat (1995). In general, an isotope mass balance calculation for a typical lake (Figure 8) requires measurement or estimation of the isotopic composition of all relevant water balance components. Liquid components, namely inflows, lake volume, and outflows, can often be directly sampled over time and appropriately weighted to provide mean estimates of their isotopic compositions. Owing to problems associated with direct sampling of evaporating moisture, the isotopic composition of evaporate is commonly derived indirectly using the linear resistance model of Craig and Gordon (1965), which requires estimates of temperature, relative humidity and the isotopic composition of ambient atmospheric moisture (δ_A). In a situation where all the isotope composition of all water balance components can be characterized, solution of the isotope mass balance allows for evaporation to be computed as a fraction of the total inflows (*E/I*).

A number of recent isotope-based studies have developed and refined approaches for application of isotope mass balance methods in seasonal climates of northern Canada. These studies include detailed comparisons of weekly to monthly evaporation in small, well-instrumented lakes using non-steady isotope balance methods (Gibson *et al.*, 1996a,b, 1998; Gibson, 2002a), regional comparisons of long-term water balance among lakes in boreal and Arctic areas (Gibson 2001, 2002a; Gibson *et al.*, 2002b; Gibson and Edwards, 2002), and application of evaporation pans and cryogenic vapour sampling to characterize isotopic composition of atmospheric moisture near the ground (Gibson *et al.*, 1999). Overall, these studies have shown that application of isotope mass balance using pan-derived atmospheric moisture and laboratory-determined values for kinetic fractionation parameters (see Gonfiantini (1986)) yields consistent results for short time periods when compared with a conventional water balance, where evaporation is determined using the Bowen ratio and aerodynamic profiling methods.

Various steady-state and non-steady-state formulations have been utilized, depending on the particular application (Gibson, 2002a,b). Owing to pronounced seasonal enrichment in lakes during the ice-free period in many parts of Canada, particularly the northern regions, it is often necessary to apply transient models for weekly or monthly studies (Gibson *et al.*, 1996a, 1998), although simplified steady-state models that account for seasonal fluctuations in the components have also been used for comparative analyses on longer time scales (Gibson *et al.*, 2002b). Evaporation calculations have commonly been performed independently for the isotopes of oxygen and hydrogen to provide a subsequent check on results. In general, it has been possible to simplify the number of required isotopic measurements through development of relationships between the

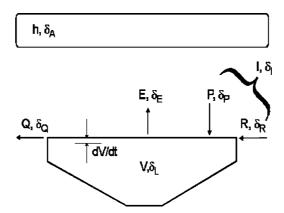


Figure 8. Schematic illustrating the major water and isotope mass balance components (fluxes and storages) for a well-mixed lake. Note that h is relative humidity of the atmosphere, Q is surface and subsurface outflow, V is lake volume, E is evaporation, I is combined inputs, including precipitation on the lake surface P and surface and subsurface inflow R, and δ values refer to isotopic composition of the respective components

various components. For example, shallow lakes are generally well mixed during the open water period, and outflows often acquire the isotopic signature of lake water, such that single water samples can be used to characterize δ_L and δ_Q for a given time. In addition, the isotopic composition of combined inflow sources is often close to that of mean annual precipitation, and atmospheric moisture is typically close to isotopic equilibrium with atmospheric moisture during the evaporation season, such that δ_I and δ_A can be evaluated from time-series records of δ_P . Although beyond the scope of this article, the validity of such assumptions have been discussed elsewhere (Gibson, 2001).

In stratified lakes, it is often necessary to account separately for epilimnion and hypolimnion volumes and exchanges, provided these have distinct isotopic compositions (Gat, 1995). Neglecting stratification can lead to overestimation of the importance of evaporation loss if sampling is conducted during dry, stratified periods, and underestimation of evaporation loss if sampling is conducted during wet, stratified periods (Gibson *et al.*, 2002b). Inflow bypass or short-circuiting of the system may also reduce the effective volume of the lake during wet periods or reduce the effective input in the opposite situation. Incomplete lateral mixing within the lake can also be a potential source of error when applying isotope mass balance to large lakes. In principle, incomplete mixing can be characterized by spatial and temporal sampling to constrain potential errors to any desired level of precision, although this is not always practical. A simple approximation for systems with similar epilimnion and hypolimnion compositions is to use an average value to represent the undifferentiated lake volume (Gibson *et al.*, 2002b).

Isotope mass balance methods have been applied in conjunction with regional sampling surveys to compare water balance parameters such as throughflow, water residence time and catchment runoff to lakes, thus providing a quantitative basis for examining natural landscape-lake connections and natural/anthropogenic impacts (e.g. forest fire or harvesting) on biogeochemistry of watershed systems (e.g. Gibson et al., 2002b). In combination with physically based estimates of evaporation and precipitation, the method has also been applied to calculate catchment water yield parameters such as runoff/precipitation ratios (R/P). One significant ambiguity noted in a recent Boreal Shield study by Gibson et al. (2002b) was that derived water yields exceeded the available precipitation input in 15% of the headwater lake systems. Although uncertainty in the isotope mass balance approach and difficulty in defining catchment boundaries in low-relief terrain were clearly noted as contributing sources of error, the systematic influence of regional groundwater inflow was not considered. Closer examination of these results (Figure 9) suggests a frequent pattern of water yield excess (R/P > 1) in lower elevation catchments that were also typically dominated by fens, compared with higher elevation catchments that were typically dominated by bogs and tended to have modest water yields (R/P < 1). From this perspective, the results may imply that regional groundwater flow derived from outside the topographic catchment area is significant in many of the fen-dominated, lower elevation basins. This explanation is consistent with basic understanding of the origin and water cycle of fens in the region (Halsey and Devito, 2005).

As noted previously, local and regional sampling surveys in northern Canada have revealed a pronounced latitudinal steepening of the slope of local evaporation lines from about 5 to 7 in $\delta^2 H - \delta^{18} O$ space over the latitude range of 50 to 71 °N (Figure 3). The slope of LELs reported from studies at lower latitudes typically range from about 4 to 5.5 (Dinçer, 1968; Gat, 1995). As explained by Gibson (2002b), the elevated slopes observed at high latitudes likely reflect a progressive decoupling of the hydrologic and atmospheric isotope signals with enhanced seasonality. Although the isotopic composition of input to the system varies closely with the mean annual δ_P in all systems, the isotopic composition of atmospheric moisture δ_A is strongly biased toward conditions during the evaporation season, which would tend to produce higher LEL slopes (see Gat (1996)). A revised conceptual model of isotopic enrichment in seasonal climates (Figure 10) illustrates that the use of evaporation-flux-weighted parameters significantly improves the reproducibility of the LEL slopes and improves the consistency of the water balance estimates predicted by each tracer, while maintaining the experimental values for the kinetic fractionations for both oxygen and hydrogen (see Vogt (1976) and Gonfiantini (1986)). An interesting point that is particularly relevant to palaeoclimate studies is that temporal changes in seasonality may have altered the slope of the local evaporation in the past. Application of dual

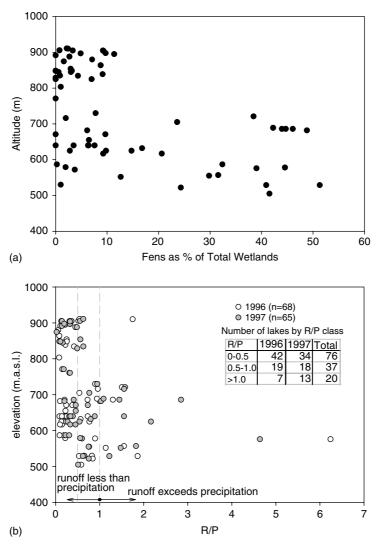


Figure 9. (a) Systematic wetland distribution in headwater lake catchments, Boreal Plains region, northern Alberta, showing increase in percentage of fen cover with decreasing elevation. (b) Variations in isotope-based (δ^{18} O) estimates of runoff ratios (R/P) in the same network of lakes based on data from Gibson *et al.* (2002a,b). Plot and inset table show that the majority of lakes have R/P < 1, as expected for catchments with no external groundwater sources. Conditions where R/P > 1, observed primarily at lower elevations, and higher percentage of fen cover in these areas suggest contributions of groundwater flow to these systems from outside the catchment area

¹⁸O and ²H tracers to lake sediment archives may, therefore, be able to trace changes in palaeoslope of the evaporation line to provide a basis for examining past seasonality signals. For modern water balance applications, the use of non-weighted atmospheric moisture values and standard exchange parameters can result in substantial errors in computed long-term values for evaporation to inflow ratios, particularly for strongly seasonal climates, where errors may be as high as 50% for low throughflow, high-evaporation lakes (Gibson, 2002b).

One promising aspect of the isotope balance approach is that it is field based and can be readily incorporated in water quality surveys in remote or ungauged basins to provide hydrological control for evaluating the water quantity-quality relationships. Recent studies (McEachern *et al.*, 2000; Prepas *et al.*, 2001) have applied

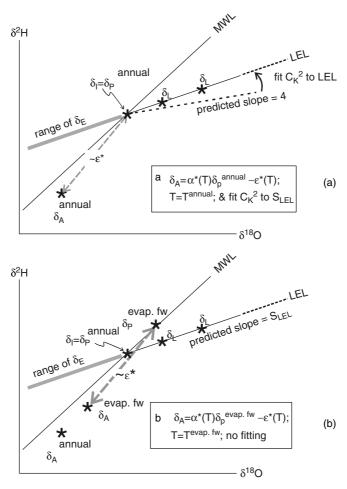


Figure 10. Conceptual models showing isotope composition of major water balance components relative to the MWL and LEL in $\delta^2 H - \delta^{18} O$ space: (a) original model assuming isotopic equilibrium between atmospheric moisture and precipitation (e.g. Gibson *et al.*, 1993b). Predicted slopes fall close to 4 and require fitting of the isotope exchange parameters to obtain good agreement between tracers; (b) refined model assuming equilibrium between flux-weighted precipitation and atmospheric moisture. Predicted slopes are close to the observed LEL and do not require fitting of exchange parameters. δ values denote isotope compositions where δ_P is precipitation, δ_A is atmospheric moisture, δ_E is evaporating moisture, and δ_L are various lakewaters. C_K^2 is the kinetic fractionation constant for deuterium, $\alpha^*(T)$ and $\epsilon^*(T)$ are the equilibrium fractionation and separation factors respectively for each isotope species, and T is ambient temperature. Superscript 'annual' and 'evap. fw' denote mean annual and evaporation flux-weighted values (modified from Gibson (2002b))

the technique to study phosphorus loadings due to forest fire and landscape variables influencing nutrients and phytoplankton communities in Boreal Subarctic and Boreal Plains regions of northern Alberta. Notably, isotope-based methods enabled the latter study to ascertain that mean water residence time t was more than 20-fold longer for upland-dominated lakes than for wetland-dominated ones (11 years and 0.5 years respectively), attributable to the deeper lake basins and smaller water yields within the upland-dominated systems. Positive associations (r = 0.65) were also noted between lakewater residence time and alkalinity, conductivity, HCO_3^- , Mg^{2+} , and K^+ , suggesting the influence of hydrological setting, specifically lake flushing rates for some but not all dominant ions. The isotope-based estimates of effective drainage basin area eDBA = ($R/P \times DBA$), where DBA is the topographically defined basin area, were also positively related to colour and percentage bog cover ($r^2 = 0.40$ and 0.37 respectively, P < 0.001) and negatively related to drainage basin slope and percentage upland cover ($r^2 = 0.30$ and 0.47 respectively, P < 0.001). In wetland-dominated lakes, eDBA

was found to be a stronger correlate with dissolved organic carbon and total nitrogen than DBA. Within the whole dataset, eDBA was more strongly associated with lakewater colour than DBA, suggesting a connection with colour-producing wetlands. Colour concentration, being highest in wetland lakes, was correlated with the ratio of isotopically defined effective drainage basin area to lake volume (eDBA/LV, $r^2 = 0.63$). Overall, the isotope-based indices allowed for better understanding of the relative differences between water balance among the lakes than the physical watershed characteristics alone, which illustrates the added value of incorporating isotopes in such water quality surveys. Several current studies are also incorporating isotope mass balance to the study of lake systems in the Peace-Athabasca delta region by Wolfe and others and the Oil Sands Regional Aquatic Monitoring Program (RAMP), both regional surveys being situated in northern Alberta.

ISOTOPE PALAEOHYDROLOGY FROM LAKE SEDIMENT RECORDS

Physically based understanding of stable isotope behaviour in modern lake systems, and the occurrence of robust archives of lake water δ^{18} O contained in inorganic and organic fractions of lake sediments, have also stimulated a wide range of palaeolimnological studies. These have generally focused on reconstructing past hydrology and hydroclimatology, inferred from isotopic records in bulk carbonate and molluscs, ostracodes, aquatic cellulose, and biogenic silica as reviewed elsewhere (Talbot, 1990; Talbot and Kelts, 1990; Edwards, 1993; Li and Ku, 1997; Holmes, 1996; Ito, 2001; Wolfe *et al.*, 2001a,b; Schwalb, 2003). Interpretation of lake sediment-derived δ^{18} O stratigraphic profiles generally involves separating primary isotopic effects caused by shifts in the oxygen isotope composition of source water (i.e. precipitation and inflow) from those associated with secondary hydrological processes, such as evaporative ¹⁸O-enrichment. Hydroclimatic factors controlling these isotopic effects have been discussed in detail above.

Over the past 30 years, lake sediment isotope palaeohydrological research in Canada has largely been concentrated along its southern border in the Laurentian Great Lakes and adjacent region, utilizing both carbonate and organic fractions. The Great Lakes have been at the forefront of this research, with multiple isotopic records recovered from Lake Huron (e.g. Lewis et al., 1994; Rea et al., 1994b; Dettman et al., 1995), Lake Michigan (e.g. Colman et al., 1994a,b; Forester et al., 1994), Lake Erie (e.g. Fritz et al., 1975; Lewis and Anderson, 1992; Tevesz et al., 1997), and Lake Ontario (e.g. Duthie et al., 1996; Wolfe et al., 2000), which have played a key role in reconstructing the hydrological evolution of these systems and climatic conditions since deglaciation. For example, some of these records have contributed to the debate over the cause and impact of the Younger Dryas in the Great Lakes region (Lewis and Anderson, 1992; Rea et al., 1994b; also see Yu and Eicher (1998) and Yu (2000)), a 1000 year long period of marked cooling that interrupted the deglacial transition into the Holocene. A major related focus has been to elucidate the history of meltwater drainage from Glacial Lake Agassiz upstream and the Laurentide Ice Sheet through the Great Lake basins (e.g. Colman et al., 1994a,b; Forester et al., 1994; Rea et al., 1994a; Dettman et al., 1995). A strongly ¹⁸Odepleted signature has typically been used to trace the influx of Lake Agassiz waters, although this has been questioned by recent isotope studies of ostracodes, sediment cellulose and porewater from sediment cores retrieved from the Lake Agassiz basin (Last et al., 1994; Buhay and Betcher, 1998; Birks et al., 2005). These data suggest a more ¹⁸O-enriched composition for Lake Agassiz, which has significant implications for late glacial-early Holocene drainage history through eastern North America, as well as the subsequent impact on North Atlantic oceanic circulation and climate (Broecker et al., 1989).

While many of the above-mentioned studies have strongly or exclusively relied on the oxygen isotope record from archives in lake sediments, stable carbon isotope records have also been used to assess past natural and human-induced hydrological variability in the Great Lakes. For example, a record of shifting interaction between Hamilton Harbour and the larger Lake Ontario was facilitated by comparison of harbour and offshore cellulose carbon isotope records, interpreted largely to reflect site-specific lake water dissolved inorganic carbon isotope composition (Wolfe *et al.*, 2000). Results indicated that artificial excavation of a ship canal through the Burlington Bar in 1823, which had provided a natural impediment to exchange between

Hamilton Harbour and Lake Ontario, led to a 30–100% increase in mixing between the two water bodies and attenuation of anthropogenic-driven eutrophication in the harbour. More conventional uses of carbon (and nitrogen) isotopes in lake sediment cores have been used to document nutrient loading history in Lake Ontario (e.g. Schelske and Hodell, 1991; Hodell and Schelske, 1998) and Lake Erie (e.g. Schelske and Hodell, 1995; Ostrom *et al.*, 1998).

Lake sediment oxygen isotope records from several small lakes in the Great Lakes region of southern Ontario have also been used to reconstruct late-glacial and Holocene hydroclimatology (Edwards and Fritz, 1988; Edwards and McAndrews, 1989; Edwards et al., 1996; Yu et al., 1997; Yu and Eicher, 1998; Yu, 2000). For example, abrupt late-glacial-early Holocene δ^{18} O excursions to lower values at Twiss Marl Pond and Crawford Lake correspond to the timing of the Younger Dryas, as well as the Preboreal Oscillation, and provide evidence for atmospheric propagation of these climatic events into central North America (Yu and Eicher, 1998; Yu, 2000). Lake sediment isotope records from Little Lake, Inglesby Lake, Weslemkoon Lake, and Hamilton Harbour, in combination with an independent record of precipitation δ^{18} O from wood cellulose obtained from a site near Brampton (Edwards and Fritz, 1986), are consistent with progressive warming and moistening from the post-glacial to the mid-Holocene as the influence of Arctic air diminished and warm, moist ¹⁸O-enriched air masses from the Gulf of Mexico became increasingly prevalent (Edwards and Fritz, 1988; Edwards and McAndrews, 1989; Duthie et al., 1996; Edwards et al., 1996). A strongly contrasting isotope-climate history marked by mid-Holocene aridity has been proposed by Yu et al. (1997), based mainly on interpretation of a marl δ^{18} O record from Crawford Lake, and thus apparent subregional inconsistencies remain to be resolved. Notably, a composite Holocene precipitation δ^{18} O record for southern Ontario presented by Edwards et al. (1996) compares well with a kerogen-inferred lake water δ^2 H record from Austin Lake, Michigan (Krishnamurthy et al., 1995; Wolfe et al., 2001), and points to the intriguing potential of coupling oxygen and hydrogen isotope tracers in multiple archives from the same lake sediment record to deconvolute hydroclimatic controls on lake water isotope composition history unambiguously.

In north-central Canada, recent lake sediment isotope studies have extensively relied on aquatic cellulose to provide new quantitative insight into isotope-climate history associated with the expansion of forest–tundra vegetation during the mid-Holocene (MacDonald *et al.*, 1993; Wolfe *et al.*, 1996; Edwards *et al.*, 1996). Cellulose-inferred lake water δ^{18} O records from three lakes in strongly varying hydrological settings along the northern boreal treeline were used to distinguish the effects of evaporative ¹⁸O-enrichment from shifting precipitation δ^{18} O (Edwards *et al.*, 1996).

Results from isotope mass balance modelling indicated that forest-tundra expansion between 5000 and 3000 14 C years BP was associated with a 10–15% increase in summer relative humidity compared with the present. Following 5000 14 C years BP, estimated precipitation δ^{18} O is consistent with modern isotope-temperature relations, with higher values than present corresponding to a mean annual temperature increase of about 3°C during forest-tundra expansion. In the early Holocene, however, precipitation δ^{18} O values of about 4‰ higher than present (when temperatures were at least as cold as present) are not in harmony with the isotope-temperature relation that was established after 5000 14 C years BP. Edwards *et al.* (1996) suggested that these high values may, in part, reflect an increase in the efficiency of long-distance moisture transport (leading to a decrease in rain-out isotopic effects), consistent with a dominantly zonal air mass circulation and higher cloud base over the Western Cordillera (Bryson and Wendland, 1967; Dean *et al.*, 1996).

New multidisciplinary studies of present and past hydro-ecology are currently being conducted in the Mackenzie basin deltas (MBDs) of northwestern Canada. These are being spearheaded by the use of isotope tracers to assess water balance in selected lakes and to detect events such as high-water flooding from distributary channels, which are difficult to monitor directly because of the remote setting and extremely subdued topography of the MBDs. Information about the present hydrological variability of lakes is crucial to the interpretation of a suite of palaeolimnological indicators that are being used in company with cellulose oxygen isotope data to reconstruct the hydro-ecological history of MBD lakes. Complementary isotope timeseries are also being developed from tree-ring sequences in the MBDs to reconstruct past climate and flood frequency, the latter modelled after similar efforts in the Red River basin of southern Manitoba (Buhay et al.,

2002). Results will be used to address pressing concerns related to the potential environmental impact of river regulation, resource development and climate variability on the MBDs (see Wolfe *et al.* (2002) and Edwards *et al.* (2004)).

FUTURE DIRECTIONS

It can be argued that Canadian researchers have played an important role in the development and refinement of isotope hydrology techniques and in support of cooperative global monitoring. Improvement of Canadian infrastructure for isotope-based research, particularly in the last decade, and a growing awareness of the potential value of incorporating isotope tracers as a component of broadly based hydrological research programmes, has undoubtedly provided fertile ground for significant advances to be made in the future. It is important to note that Canadian progress in isotope hydrology will continue to rely extensively on international collaboration, expertise, and scientific exchange.

One emerging avenue of international research is the integration of stable isotopes of water into ocean, atmosphere, and land-surface hydrological models. These models provide capability for tracking the isotopic composition of reservoirs and fluxes, and simulating the isotopic fractionation processes. As such, they offer a potentially powerful tool for model evaluation and for examining the underlying causes of water-cycle variability. To date, isotopes are operationally implemented in several global climate models (e.g. ECHAM-4, GISS, FORSGC AGCM), and new regional climate models with isotope capability are also under development (e.g. REMO). A version of the Swedish HBV hydrological model incorporating stable isotopes has also been tested at the small catchment scale to simulate isographs (isotope hydrographs), and has been used to develop more realistic hydrological parameterization schemes based on a 'soft data' optimization procedure (J.J. McDonnell, Oregon State University, personal communication). A US DOE-supported water-cycle pilot study involving incorporation of isotopes into a mesoscale atmospheric model (MM5) and several land-surface models (NCAR-LSM, TOPMODEL, TOPLATS) is also planned over the next 10 years. Great potential also exists for application of isotopes in hydrological models at the continental scale (e.g. Stadnyk et al., 2005). In future, the coupling of continental-scale hydrological models with general circulation models (GCMs), including incorporation of evapotranspiration feedbacks to the atmosphere, could potentially improve the realism of the GCMs' water and tracer fluxes. Likewise, such a coupled approach could benefit the study of hydrological processes and isotope distribution at the continental scale, and could serve as a model diagnostic used in a similar way to the HBV model run at the small scale. In order to benefit from advancements in new isotope diagnostic models, a commitment must be made to maintain and preferably expand the current scope of water sampling within hydrometric networks in Canada and globally.

REFERENCES

Allan C, Roulet NT. 1994. Runoff generation in zero order Precambrian Shield catchments: the stormflow response of a heterogeneous landscape. *Hydrological Processes* 8: 369–388.

Araguás-Araguás L, Froehlich K, Rozanski K. 2000. Deuterium and oxygen-18 isotope composition of precipitation and atmospheric moisture. *Hydrological Processes* 16: 1341–1355.

Aravena R, Harrison SM, Barker JF, Abercrombie H, Rudolph D. 2003. Origin of methane in the Elk Valley Coalfield, southeastern British Columbia, Canada. *Chemical Geology* **195**: 219–227.

Birks SJ. 2003. Water isotope partitioning in aquitards and precipitation on the northern Great Plains. PhD thesis, University of Waterloo. Birks SJ, Remenda VH, Edwards TWD. 2000. Clay aquitards as isotopic archives of Holocene palaeoclimate in the Northern Great Plains: sensitivity analysis. Hydrological Processes 14: 1523–1536.

Birks SJ, Gibson JJ, Gourcy L, Aggarwal PK, Edwards TWD. 2002. Maps and animations offer new opportunities for studying the global water cycle. EOS 83(37): Electronic supplement, http://www.agu.org/eos_elec/eeshome.html.

Birks SJ, Edwards TWD, Remenda VW. 2005. Isotopic stratification of early Glacial Lake Agassiz. *Palaeogeography, Palaeoclimatology, Palaeoecology* (in press).

Blowes DW, Gillham RW. 1988. The generation and quality of streamflow on inactive uranium tailings near Elliot Lake, Ontario. *Journal of Hydrology* 97: 1–22.

- Bonsal BR, Lawford RG. 1999. Teleconnections between El Niño and La Niña events and summer extended dry spells on the Canadian Prairies. *International Journal of Climatology* **19**: 1445–1458.
- Bottomley DJ, Craig D, Johnston LM. 1985. Neutralization of acid runoff by groundwater discharge to streams in Canadian Precambrian Shield watersheds. *Journal of Hydrology* **75**: 1–26.
- Bottomley DJ, Craig D, Johnston LM. 1986. Oxygen-18 studies of snowmelt runoff in a small Precambrian Shield watershed: implications for streamwater acidification in acid-sensitive terrain. *Journal of Hydrology* **88**: 213–234.
- Brassard P, Waddington JM, Hill AR, Roulet NT. 2000. Modelling groundwater–surface water mixing in a headwater wetland; implications for hydrograph separation. *Hydrological Processes* 14: 2697–2710.
- Broecker WS, Kennett JP, Flower BP, Teller JT, Trumbore S, Bonani G, Wolfli W. 1989. Routing of meltwater from the Laurentide Ice Sheet during the Younger Dryas cold episode. *Nature* **341**: 318–321.
- Brunel JP, Simpson HJ, Herczeg AL, Whitehead R, Walker G. 1992. Water Resources Research 28: 1407-1416.
- Bryson RA, Wendland WM. 1967. Tentative climatic patterns for some late-glacial and postglacial episodes in central North America. In *Life, Land and Water*, Mayer-Oakes WJ (ed.). University of Manitoba Press: Winnipeg; 271–298.
- Buhay WM, Betcher RN. 1998. Paleohydrologic implications of ¹⁸O enriched Lake Agassiz water. *Journal of Paleolimnology* **19**: 285–296. Buhay WM, Blair D, Nielsen E, St George S, Brooks G. 2002. Isotopic records of past hydroclimatic change in the Red River Basin, Southern Manitoba, Canada. *PAGES News* **10**: 9–10.
- Buttle JM. 1994. Isotope hydrograph separations and rapid delivery of pre-event water from drainage basins. *Progress in Physical Geography* **18**: 16–41.
- Buttle JM, Peters DL. 1997. Hydrograph separation using isotopic and geochemical tracers: a re-evaluation. *Hydrological Processes* 11: 557–573.
- Buttle JM, Sami K. 1990. Recharge processes during snowmelt: an isotopic and hydrometric investigation. *Hydrological Processes* 4: 343–360.
- Buttle JM, Sami K. 1992. Testing the groundwater ridging hypothesis of streamflow generation during snowmelt in a forested catchment. *Journal of Hydrology* 135: 53–72.
- Buttle JM, Vonk AM, Taylor CH. 1995. Applicability of isotopic hydrograph separation in a suburban basin during snowmelt. *Hydrological Processes* 9: 197–211.
- Cameron EM, Hall GEM, Veizer J, Krouse HR. 1995. Isotopic and elemental hydrogeochemistry of a major river system; Fraser River, British Columbia, Canada. *Chemical Geology* **122**: 149–169.
- Cey EE, Rudolph DL, Parkin GW, Aravena R. 1998. Quantifying groundwater discharge to a small perennial stream in southern Ontario, Canada. *Journal of Hydrology* 210: 21–37.
- Clark ID, Fritz P. 1997. Environmental Isotopes in Hydrogeology. CRC Press.
- Colman SM, Forester RM, Reynolds RL, Sweetkind DS, King JW, Gangemi P, Jones GA, Keigwin LD, Foster DS. 1994a. Lake-level history of Lake Michigan for the past 12,000 years: the record from deep lacustrine sediments. *Journal of Great Lakes Research* 20: 73–92.
- Colman SM, Keigwin LD, Forester RM. 1994b. Two episodes of meltwater influx from Lake Agassiz into the Lake Michigan basin and their climatic contrasts. *Geology* 22: 547–550.
- Craig H. 1961. Isotopic variations in meteoric waters. Science 133: 1702-1703.
- Craig H, Gordon LI. 1965. Deuterium and oxygen-18 variations in the ocean and marine atmosphere. In Tongiorgi E (ed.). Stable Isotopes in Oceanographic Studies and Paleotemperatures, Pisa: Cons. Naz. Rich. Lab. Geol. Nucl.; 9–130.
- Dansgaard W. 1964. Stable isotopes in precipitation. *Tellus* **16**: 436–468.
- Dean WE, Ahlbrandt TS, Anderson RY, Bradbury JP. 1996. Regional aridity in North America during the middle Holocene. *The Holocene* 6: 145–155.
- Dettman DL, Smith AJ, Rea DK, Moore Jr TC, Lohmann KC. 1995. Glacial meltwater in Lake Huron during early postglacial time as inferred from single-valve analysis of oxygen isotopes in ostracodes. *Quaternary Research* 43: 297–310.
- Dincer T. 1968. The use of oxygen-18 and deuterium concentrations in the water balance of lakes. *Water Resources Research* 4: 1289–1305. Douglas M, Clark ID, Raven K, Bottomley D. 2000. Groundwater mixing dynamics at a Canadian Shield mine. *Journal of Hydrology* 235: 88–103.
- Duthie HC, Yang J-R, Edwards TWD, Wolfe BB, Warner BG. 1996. Hamilton Harbour, Ontario: 8300 years of limnological and environmental change inferred from microfossil and isotopic analyses. *Journal of Paleolimnology* 15: 79–97.
- Ecoregions Working Group. 1989. *Ecoclimatic regions of Canada, first approximation*. Ecological Land Classification Series, No. 23. Sustainable Development Branch, Conservation and Protection, Environment Canada, Ottawa.
- Edwards TWD. 1993. Interpreting past climate from stable isotopes in continental organic matter. In *Climate Change in Continental Isotopic Records*, Swart PK, Lohmann KC, McKenzie J, Savin S (eds). Geophysical Monograph 78. American Geophysical Union: Washington; 333–341.
- Edwards TWD, Fritz P. 1986. Assessing meteoric water composition and relative humidity from ¹⁸O and ²H in wood cellulose: paleoclimatic implications for southern Ontario, Canada. *Applied Geochemistry* 1: 715–723.
- Edwards TWD, Fritz P. 1988. Stable-isotope paleoclimate records for southern Ontario, Canada: comparison of results from marl and wood. *Canadian Journal of Earth Sciences* 25: 1397–1406.
- Edwards TWD, McAndrews JH. 1989. Paleohydrology of a Canadian Shield lake inferred from ¹⁸O in sediment cellulose. *Canadian Journal of Earth Sciences* **26**: 1850–1859.
- Edwards TWD, Wolfe BB, MacDonald, GM. 1996. Influence of changing atmospheric circulation on precipitation δ^{18} O-temperature relations in Canada during the Holocene. *Quaternary Research* **46**: 211–218.
- Edwards TWD, Wolfe BB, Gibson JJ, Hammarlund D. 2004. Use of water isotope tracers in high-latitude hydrology and paleohydrology. In *Long-term Environmental Change in Arctic and Antarctic Lakes*, Pienitz R, Douglas M, Smol JP (eds). Kluwer Academic Publishers: Dordrecht, The Netherlands; Chapter 7: 187–207.

- Feng Z, Taylor S, Renshaw CE. 2002. Isotopic evolution of snowmelt 1. A physically based one-dimensional model. *Water Resources Research* DOI: 10.1029/2001WR000814.
- Fitzgerald DF, Price JS, Gibson JJ. 2003. Hillslope–swamp interactions and flow pathways in a hypermaritime rainforest, British Columbia. *Hydrological Processes* 17: 3005–3022.
- Forester RM, Colman SM, Reynolds RL, Keigwin LD. 1994. Lake Michigan's late Quaternary limnological and climate history from ostracode, oxygen isotope, and magnetic susceptibility. In The southern Lake Michigan coastal erosion study Folger DW, Colman SM, Barnes PW (eds). *Journal of Great Lakes Research* 1: 93–107.
- Fritz P, Fontes JCh. 1980. Introduction. In *Handbook of Environmental Isotope Geochemistry*, volume 1, Fritz P, Fontes JCh (eds). Elsevier: New York: 1–19.
- Fritz P, Anderson TW, Lewis CFM. 1975. Late Quaternary climatic trends and history of Lake Erie from stable isotope studies. *Science* **190**: 267–269.
- Fritz P, Cherry JA, Weyer KU, Sklash MG. 1976. Storm runoff analyses using environmental isotopes and major ions. In *Interpretation of Environmental Isotope and Hydrochemical Data in Groundwater Hydrology*. International Atomic Energy Agency: Vienna; 111–130.
- Fritz P, Drimmie RJ, Frape SK, O'Shea K. 1987. The isotopic composition of precipitation and groundwater in Canada. In *Isotope techniques in water resources developments, IAEA Symposium 299*, March, Vienna; 539–550.
- Froehlich K, Gibson JJ, Aggarwal PK. 2002. Deuterium excess in precipitation and its climatological significance. *Study of environmental change using isotope techniques*. C&S Papers Series 13/P. 54–65. International Atomic Energy Agency: Vienna, Austria.
- Gat JR. 1970. Environmental isotope balance of Lake Tiberias. Isotopes in Hydrology 1970. IAEA: Vienna, Austria; 151-162.
- Gat JR. 1981. Lakes. In Stable Isotope Hydrology—Deuterium and Oxygen-18 in the Water Cycle, Gat JR, Gonfiantini R (eds). IAEA Technical Report Series No. 210. IAEA: Vienna; 203–221.
- Gat JR. 1995. Stable isotopes of fresh and saline lakes. In *Physics and Chemistry of Lakes*, Lerman A, Imboden D, Gat J (eds). Springer-Verlag: New York; 139–166.
- Gat JR. 1996. Oxygen and hydrogen isotopes in the hydrological cycle. Annual Review of Earth and Planetary Science 24: 225-262.
- Gat JR, Gonfiantini R (eds). 1981. Stable Isotope Hydrology: Deuterium and Oxygen-18 in the Water Cycle. IAEA Technical Report Series No. 210. IAEA: Vienna.
- Gat JR, Bowser CJ, Kendall C. 1994. The contribution of evaporation from the Great Lakes to the continental atmosphere: estimate based on stable isotope data. *Geophysical Research Letters* 21: 557–560.
- Gibson JJ. 1996. Non-steady isotopic methods for estimating lake evaporation: development and validation in Arctic Canada. PhD thesis, University of Waterloo.
- Gibson JJ. 2001. Forest-tundra water balance signals traced by isotopic enrichment in lakes. Journal of Hydrology 251: 1-13.
- Gibson JJ. 2002a. Short-term evaporation and water budget comparisons in shallow arctic lakes using non-steady isotope mass balance *Journal of Hydrology* **264**: 247–266.
- Gibson JJ. 2002b. A new conceptual model for predicting isotope enrichment of lakes in seasonal climates. *International Geosphere Biosphere Programme IGBP PAGES News* 10: 10–11.
- Gibson JJ, Edwards TWD. 2002. Regional surface water balance and evaporation—transpiration partitioning from a stable isotope survey of lakes in northern Canada. *Global Biogeochemical Cycles*. DOI: 10·1029/2001GB001839.
- Gibson JJ, Prowse TD. 1999. Isotopic characteristics of ice cover in a large northern river basin. Hydrological Processes 13: 2537-2548.
- Gibson JJ, Prowse TD (eds). 2000. ISOBALANCE Special Issue. Hydrological Processes 14: 1341-1536.
- Gibson JJ, Prowse TD. 2002. Stable isotopes in river ice: identifying primary over-winter streamflow signals and their hydrological significance. *Hydrological Processes* **16**: 873–890.
- Gibson JJ, Edwards TWD, Prowse TD. 1993a. Runoff generation in a high boreal wetland in northern Canada. Nordic Hydrology 24: 213-224.
- Gibson JJ, Edwards TWD, Bursey GG, Prowse TD. 1993b. Estimating evaporation using stable isotopes: quantitative results and sensitivity analysis for two catchments in northern Canada. *Nordic Hydrology* 24: 79–94.
- Gibson JJ, Edwards TWD, Prowse TD. 1996a. Development and validation of an isotopic method for estimating lake evaporation. Hydrological Processes 10: 1369–1382.
- Gibson JJ, Prowse TD, Edwards TWD. 1996b. Evaporation from a small lake in the continental arctic using multiple methods. *Nordic Hydrology* 27: 1–24.
- Gibson JJ, Reid R, Spence C. 1998. A six-year isotopic record of lake evaporation in the Canadian subarctic. *Hydrological Processes* 12: 1779–1992.
- Gibson JJ, Edwards TWD, Prowse TD. 1999. Pan-derived isotopic composition of water vapour and its variability in northern Canada. *Journal of Hydrology* 217: 55–74.
- Gibson JJ, Price JS, Aravena R, Fitzgerald DF, Maloney D. 2000. Runoff generation in a hypermaritime bog–forest upland. *Hydrological Processes* 14: 2711–2730.
- Gibson JJ, Aggarwal P, Hogan J, Kendall C, Martinelli LA, Stichler W, Rank D, Goni I, Choudhry M, Gat J, Bhattacharya S, Sugimoto A, Fekete B, Pietroniro A, Maurer T, Panarello H, Stone D, Seyler P, Maurice-Bourgoin L, Herczeg A. 2002a. Isotope studies in large river basins: a new global research focus. *EOS* 83(52): 613–617.
- Gibson JJ, Prepas EE, McEachern P. 2002b. Quantitative comparison of lake throughflow, residency, and catchment runoff using stable isotopes: modelling and results from a survey of boreal lakes. *Journal of Hydrology* **262**: 128–144.
- Gibson JJ, Prowse TD, Pietroniro A, Wassenaar L, Koehler G. 2003. Isotope tracing of water balance and climatic variability along the Mackenzie River. In *Isotope Hydrology and Integrated Water Resources Management, 40th Anniversary International Symposium*, 19–23 May, IAEA, Vienna, Austria.
- Gonfiantini R. 1986. Environmental isotopes in lake studies. In *Handbook of Environmental Isotope Geochemistry*, volume 3, Fritz P, Fontes JCh (eds). Elsevier: New York; 113–168.
- Halsey L, Devito KJ. 2005. Hydrogeomorphic controls on pattern fen distribution and chemistry. Wetlands submitted for publication.

- Harrison SM, Molson JW, Abercrombie HJ, Barker JF, Rudolph D, Aravena R. 2000. Hydrogeology of a coal-seam gas exploration area, southeastern British Columbia, Canada; Part 1, Groundwater flow systems. *Hydrology Journal* 8: 608–622.
- Hayashi M, Quinton WL, Pietroniro A, Gibson JJ. 2004. Hydrologic functions of interconnected wetlands in a discontinuous permafrost basin indicated by isotopic and chemical signatures. *Journal of Hydrology* **296**: 81–97.
- Hélie JF, Hillaire-Marcel C, Rondeau B. 2002. Seasonal changes in the sources and fluxes of dissolved inorganic carbon through the St. Lawrence River; isotopic and chemical constraints. *Chemical Geology* **186**: 117–138.
- Hinton MJ, Schiff SL, English MC. 1994. Examining the contributions of glacial till water to storm runoff using two- and three-component hydrograph separations. *Water Resources Research* **30**: 983–993.
- Hitchon B, Krouse HR. 1972. Hydrogeochemistry of surface waters of the Mackenzie River drainage basin, Canada—III. Stable isotopes of oxygen, carbon and sulphur. *Geochimica et Cosmochimica Acta* 36: 1337–1357.
- Hodell DA, Schelske CL. 1998. Production, sedimentation, and isotopic composition of organic matter in Lake Ontario. *Limnology and Oceanography* 43: 200–214.
- Holmes JA. 1996. Trace-element and stable-isotope geochemistry of non-marine ostracod shells in Quaternary paleoenvironmental reconstruction. *Journal of Paleolimnology* **15**: 223–235.
- Hooper RJ, Kelly VJ (eds). 2001. Water Quality of Large US Rivers: Results from the US Geological Survey's National Stream Quality Accounting Network, Special Issue. *Hydrological Processes* 15: 1085–1393.
- Huddart PA, Longstaffe FI, Crowe AS. 1999. δD and δ¹⁸O evidence for inputs to groundwater at a wetland coastal boundary in the southern Great Lakes region of Canada. *Journal of Hydrology* **214**: 18–31.
- Ito E. 2001. Application of stable isotope techniques to inorganic and biogenic carbonates. In *Tracking Environmental Change Using Lake Sediments: Volume 2: Physical and Chemical Techniques*, Last WM, Smol JP (eds). Kluwer Academic Publishers: Dordrecht; 351–371. Kendall C, McDonnell JJ (eds). 1998. *Isotope Tracers in Catchment Hydrology*. Elsevier: Amsterdam.
- Killey RWD, Rao RA, Eyvindson S. 1998. Radiocarbon speciation and distribution in an aquifer plume and groundwater discharge area, Chalk River, Ontario. *Applied Geochemistry* 13: 3–16.
- Krabbenhoft DP, Bowser CJ, Anderson MP, Valley JW. 1990. Estimating groundwater exchange with lakes 1. The stable isotope mass balance method. *Water Resources Research* 26: 2445–2453.
- Krishnamurthy RV, Syrup KA, Baskaran M, Long A. 1995. Late glacial climate record of midwestern United States from the hydrogen isotope ratio of lake organic matter. *Nature* **269**: 1565–1567.
- Krouse HR, Holecek G, Steppuhn H. 1978. Detecting snowmelt in streamflow by D/H and ¹⁸O/¹⁶O abundances in two western Canadian basins. In *Stable Isotopes in the Earth Sciences*, Robinson BW (ed.). New Zealand Department of Scientific and Industrial Research: New Zealand.
- Last WM, Teller JT, Forester RM. 1994. Paleohydrology and paleochemistry of Lake Manitoba, Canada: the isotope and ostracode records. *Journal of Paleolimnology* 12: 269–282.
- Laudon H, Slaymaker O. 1997. Hydrograph separation using stable isotopes, silica and electrical conductivity: and alpine example. *Journal of Hydrology* **201**: 82–101.
- Laudon H, Hemon HF, Krouse HR, Bishop KH. 2002. Oxygen 18 fractionation during snowmelt: implications for spring flood hydrograph separation. *Water Resources Research* 38: 1258. DOI: 10·1029/2002WR001510.
- Lee D, Veizer J. 2003. Water and carbon cycles in the Mississippi River basin: potential implications for the Northern Hemisphere residual terrestrial sink. *Global Biogeochemical Cycles* 17(2): 1037. DOI: 10-1029/2002GB001984.
- Lewis CFM, Anderson TW. 1992. Stable isotope (O and C) and pollen trends in eastern Lake Erie, evidence for a locally-induced climatic reversal of Younger Dryas age in the Great Lakes basin. *Climate Dynamics* 6: 241–250.
- Lewis CFM, Moore TC, Rea DK, Dettman DL, Smith AM, Mayer LA. 1994. Lakes of the Huron basin: their record of runoff from the Laurentide Ice Sheet. *Quaternary Science Reviews* 13: 891–922.
 Li H-C, Ku T-L. 1997. δ¹³C-δ¹⁸O covariance as a paleohydrological indicator for closed-basin lakes. *Palaeogeography, Palaeoclimatology*,
- Li H-C, Ku T-L. 1997. δ¹³C-δ¹⁸O covariance as a paleohydrological indicator for closed-basin lakes. *Palaeogeography, Palaeoclimatology, Palaeoecology* **133**: 69–80.
- MacDonald GM, Edwards TWD, Moser KA, Pienitz R, Smol JP. 1993. Rapid response of treeline vegetation and lakes to past climate warming. *Nature* 361: 243–246.
- Machavaran MW, Krishnamurthy RV. 1995. Earth surface evaporative processes: a case study from the Great Lakes region of the United States based on deuterium excess in precipitation. *Geochimica et Cosmochimica Acta* 59: 4279–4283.
- Maclean RA, English MC, Schiff SL. 1995. Hydrological and hydrochemical response of a small Canadian Shield catchment to late winter rain-on-snow events. *Hydrological Processes* 9: 845–863.
- McEachern P. 2003. Surface water quality in northern Alberta: The characteristics, hydrologic controls and potential impacts from forest fire and logging. Unpublished PhD. Thesis, University of Alberta, 229pp.
- McEachern P, Prepas EE, Gibson JJ, Dinsmore P. 2000. The forest fire induced impacts on phosphorus, nitrogen and chlorophyll a concentrations in boreal sub-arctic lakes of northern Alberta. Canadian Journal of Fisheries and Aquatic Sciences 57(Suppl. 2): 73–81.
- Metcalfe RA, Buttle JM. 2001. Soil partitioning and surface store controls on spring runoff from a boreal forest peatland basin in north-central Manitoba, Canada. *Hydrological Processes* **15**: 2305–2324.
- Mook W (ed.). 2000. Environmental Isotopes in the Hydrological Cycle. IHP-V Technical Documents in Hydrology No. 39. UNESCO/IAEA: Paris/Vienna.
- Moore RD. 1989. Tracing runoff sources with deuterium and oxygen-18 during spring melt in a headwater catchment, southern Laurentians, Quebec. *Journal of Hydrology* **112**: 135–148.
- Moorman BJ, Michel FA, Drimmie RJ. 1996. Isotopic variability in Arctic precipitation as a climatic indicator. *Geoscience Canada* 23: 189-194
- Obradovic MM, Sklash MG. 1986. An isotopic and geochemical study of snowmelt runoff in a small Arctic watershed. *Hydrological Processes* 1: 15–30.

- Ostrom PH, Ostrom NE, Henry J, Eadie BJ, Meyers PA, Robbins JA. 1998. Changes in the trophic state of Lake Erie: discordance between molecular δ¹³C and bulk δ¹³C sedimentary records. *Chemical Geology* **152**: 163–179.
- Oxtobee JPA, Novakowski K. 2002. A field investigation of groundwater/surface water interaction in a fractured bedrock environment. Journal of Hydrology 269: 169–193.
- Peters DL, Buttle JM, Taylor CH, LaZerte BD. 1995. Runoff production in a forested, shallow soil, Canadian Shield basin. *Water Resources Research* 31: 1291–1304.
- Prepas EE, Planas D, Gibson JJ, Vitt DH, Prowse TD, Dinsmore WP, Halsey LA, McEachern PM, Paquet S, Scrimgeour GJ, Tonn WM, Paszkowski CA, Wolfstein K. 2001. Landscape variables influencing nutrients and phytoplankton communities in Boreal Plain lakes of northern Alberta: a comparison of wetland- and upland-dominated catchments. *Canadian Journal of Fisheries and Aquatic Sciences* 58: 1286–1299.
- Rank D, Adler A, Araguas-Araguas L, Froehlich K, Rozanski K, Stichler W. 1998. Hydrological parameters and climate signals derived from long term tritium and stable isotope time series of the river Danube. In *Isotope Techniques in the Study of Environmental Change*, IAEA, Vienna, 14–18 April 1997; 191–205.
- Rea DK, Moore Jr TC, Anderson TW, Lewis CFM, Dobson DM, Dettman DL, Smith AJ, Mayer LA. 1994a. Great Lakes paleohydrology: complex interplay of glacial meltwater, lake levels, and sill depths. *Geology* 22: 1059–1062.
- Rea DK, Moore Jr TC, Lewis CFM, Mayer LA, Dettman DL, Smith AJ, Dobson DM. 1994b. Stratigraphy and paleolimnologic record of lower Holocene sediments in northern Lake Huron and Georgian Bay. *Canadian Journal of Earth Sciences* 31: 1586–1605.
- Remenda VH, Birks SJ. 1999. Groundwater in the Palliser Triangle; an overview of its vulnerability and potential to archive climate information. In *Holocene climate and environmental change in the Palliser Triangle; a geoscientific context for evaluation of the impacts of climate change on the southern Canadian prairies*, Lemmen DS, Vance RE (eds). Bulletin—Geological Survey of Canada, Report: 534; 57–66.
- Remenda VH, Cherry JA, Edwards TWD. 1994. Isotopic composition of old ground water from Lake Agassiz: implications for late Pleistocene climate. Science 226: 1975–1978.
- Rozanski K, Araguás-Araguás L, Gonfiantini R. 1993. Isotopic patterns in global precipitation. In *Continental Isotopic Indicators of Climate*, Swart PK, McKenzie JA, Lohmann KC (eds). American Geophysical Union: Washington; 1–36.
- Schelske CL, Hodell DA. 1991. Recent changes in productivity and climate in Lake Ontario detected by isotopic analysis of sediments. Limnology and Oceanography 36: 961–975.
- Schelske CL, Hodell DA. 1995. Using carbon isotopes of bulk sedimentary organic matter to reconstruct the history of nutrient loading and eutrophication in Lake Erie. *Limnology and Oceanography* **40**: 918–929.
- Schwalb A. 2003. Lacustrine ostracodes as stable isotope recorders of late-glacial and Holocene environmental dynamics and climate. Journal of Paleolimnology 29: 265–351.
- Shabbar A, Bonsal B, Khandekar M. 1997. Canadian precipitation patterns associated with the southern oscillation. *Journal of Climate* 10: 3016–3027.
- Shabbar A, Khandekar M. 1996. The impact of El Niño-southern oscillation on the temperature field over Canada. *Atmosphere-Ocean* **34**: 401–416.
- Sie PMJ, Frape SK. 2002. Evaluation of the groundwaters from the Stripa Mine using stable chlorine isotopes. *Chemical Geology* **182**: 565–582.
- Sklash MG. 1978. The role of groundwater in storm and snowmelt runoff generation. PhD thesis, University of Waterloo, Waterloo, Ontario, Canada.
- Sklash MG. 1979. The role of groundwater in storm runoff. Journal of Hydrology 43: 45-65.
- Sklash MG, Farvolden RN. 1980. Ground water response in high runoff events. In *Proceedings of the Symposium on Watershed Management*. ASCE: Boise, ID: 743–754.
- Sklash MG, Farvolden RN. 1982. The use of environmental isotopes in the study of high-runoff events in streams. In *Isotope Studies of Hydrological Processes*, Perry EC, Montgomery CW (eds). Northern Illinois University Press: Dekalb, IL; 65–73.
- Sklash MG, Farvolden RN, Fritz P. 1976. A conceptual model of watershed response to rainfall, development through the use of oxygen-18 as a natural tracer. *Canadian Journal of Earth Sciences* 13: 271–283.
- Spoelstra J, Schiff SL, Elgood RJ, Semkin RG, Jeffries DS. 2001. Tracing the sources of exported nitrate in the Turkey Lakes Watershed using ¹⁵N/¹⁴N and ¹⁸O/¹⁶O isotopic ratios. *Ecosystems* **4**: 536–544.
- St Amour NA, Gibson JJ, Edwards TWD, Prowse TD. 2005. Isotopic time-series partitioning of streamflow components in lake- and wetland-dominated river basins, Liard Basin, Northwest Territories, Canada. *Hydrological Processes* (in press).
- Stadnyk TA, St Amour NA, Kouwen N, Edwards TWD, Pietroniro A, Gibson JJ. 2005. A groundwater seperation study in boreal wetland terrain: the WATFLOOD hydrological model compared with stable isotope tracers. *Isotopes in Environmental and Health Studies* (in press).
- Stichler W, Schotterer U. 2000. From accumulation to discharge: modification of stable isotopes during glacial and post-glacial processes. Hydrological Processes 16: 1423–1438.
- Talbot MR. 1990. A review of the palaeohydrological interpretation of carbon and oxygen isotopic ratios in primary lacustrine carbonates. *Chemical Geology (Isotope Geoscience Section)* 80: 261–279.
- Talbot MR, Kelts K. 1990. Palaeolimnological signatures from carbon and oxygen isotopic ratios in carbonates from organic carbon-rich lacustrine sediments. In *Lacustrine Basin Exploration: Case Studies and Modern Analogs*, Katz BJ (ed.). The American Association of Petroleum Geologists: Tulsa; 99–112.
- Taylor S, Feng Z, Renshaw CE. 2002. Isotopic evolution of snowmelt 2. Verification and parametrization of a one-dimensional model using laboratory experiments. *Water Resources Research* DOI 10.1029/2001WR000815.
- Telmer K, Veizer J. 2000. Isotopic constraints on the transpiration, evaporation, energy and NPP budgets of a large boreal watershed: Ottawa River Basin, Canada. *Global Biogeochemical Cycles* 14: 149–165.

- Tevesz MJS, Smith JE, Coakley JP, Risk MJ. 1997. Stable carbon and oxygen isotope records from Lake Erie sediment cores: mollusc aragonite 4600 BP-200 BP. Journal of Great Lakes Research 23: 307-316.
- Unnikrisha PV, McDonnell JJ, Kendall C. 2002. Isotopic variations in a Sierra Nevada snowpack and their relation to meltwater. Journal of Hydrology **260**: 38-57.
- Vogt HJ. 1976. Isotopentrennung bei der Verdampfung von Wasser. Staatsexamensarbeit, Universitat Heidelberg.
- Waddington JM, Devito KJ. 2001. Portable irrigation system for studying hillslope and wetland runoff generation processes. Hydrological Processes 15: 281-287.
- Waddington JM, Roulet NT, Hill AR. 1993. Runoff mechanisms in a forested groundwater discharge wetland. Journal of Hydrology 147: 37 - 60.
- Wang XF, Yakir D. 2000. Using stable isotopes of water in evapotranspiration studies, Hydrological Processes 14: 1407-1421.
- Wels C, Cornett RJ, LaZerte BD. 1990. Groundwater and wetland contributions to stream acidification: an Isotopic analysis. Water Resources Research 26: 2993-3003.
- Wels C, Cornett RJ, LaZerte BD. 1991a. Hydrograph separation: a comparison of geochemical and isotopic tracers. Journal of Hydrology **122**: 253-274.
- Wels C, Cornett RJ, LaZerte BD. 1991b. Streamflow generation in a headwater basin on the Precambrian Shield. Hydrological Processes **5**: 185-199.
- Wolfe BB, Edwards TWD, Aravena R, MacDonald GM. 1996. Rapid Holocene hydrologic change along boreal treeline revealed by δ¹³C and δ¹⁸O in organic lake sediments, Northwest Territories, Canada. Journal of Paleolimnology 15: 171–181.
- Wolfe BB, Edwards TWD, Duthie HC. 2000. A 6000-year record of interaction between Hamilton Harbour and Lake Ontario: quantitative
- assessment of recent hydrologic disturbance using ¹³C in lake sediment cellulose. *Aquatic Ecosystem Health and Management* 3: 47–54. Wolfe BB, Edwards TWD, Elgood RJ, Beuning KR. 2001a. Carbon and oxygen isotope analysis of lake sediment cellulose: methods and applications. In Tracking Environmental Change Using Lake Sediments, Volume 2: Physical and Chemical Techniques, Last WM, Smol JP (eds). Kluwer Academic Publishers: Dordrecht; 1-28.
- Wolfe BB, Edwards TWD, Beuning KRM, Elgood RJ. 2001b. Carbon and oxygen isotope analysis of lake sediment cellulose: methods and applications. In Tracking Environmental Change Using Lake Sediments: Volume 2: Physical and Chemical Techniques, Last WM, Smol JP (eds). Kluwer Academic Publishers: Dordrecht; 373-400.
- Wolfe BB, Edwards TWD, Hall RI. 2002. Past and present ecohydrology of the Peace-Athabasca delta, northern Alberta, Canada: water isotopes lead the way. PAGES News 10: 16-17.
- Yang C, Telmer K, Veizer J. 1996. Chemical dynamics of the "St. Lawrence" riverine system: δD_{H2O} , $\delta^{18}O_{H2O}$, $\delta^{18}O_{H2O}$, $\delta^{34}S_{sulfates}$, and dissolved ⁸⁷Sr/⁸⁶Sr. *Geochimica et Cosmochimica Acta* **60**: 851–866.
- Yu Z. 2000. Ecosystem response to Late glacial and early Holocene climate oscillations in the Great Lakes region of North America. Quaternary Science Reviews 19: 1723-1747.
- Yu Z, Eicher U. 1998. Abrupt climate oscillations during the last deglaciation in central North America. Science 282: 2235-2238.
- Yu Z, McAndrews JH, Eicher U. 1997. Middle Holocene dry climate caused by change in atmospheric circulation patterns: evidence from lake levels and stable isotopes. Geology 25: 251-254.
- Zuber A. 1983. On the environmental isotope method for determining the water balance of some lakes. Journal of Hydrology 61: 409-427.